
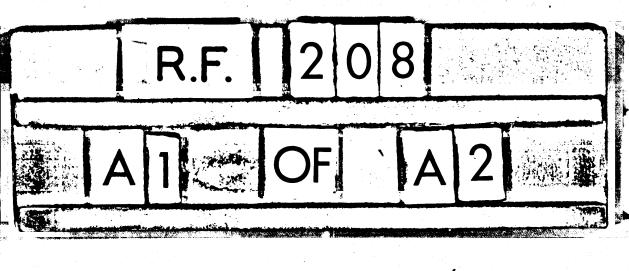
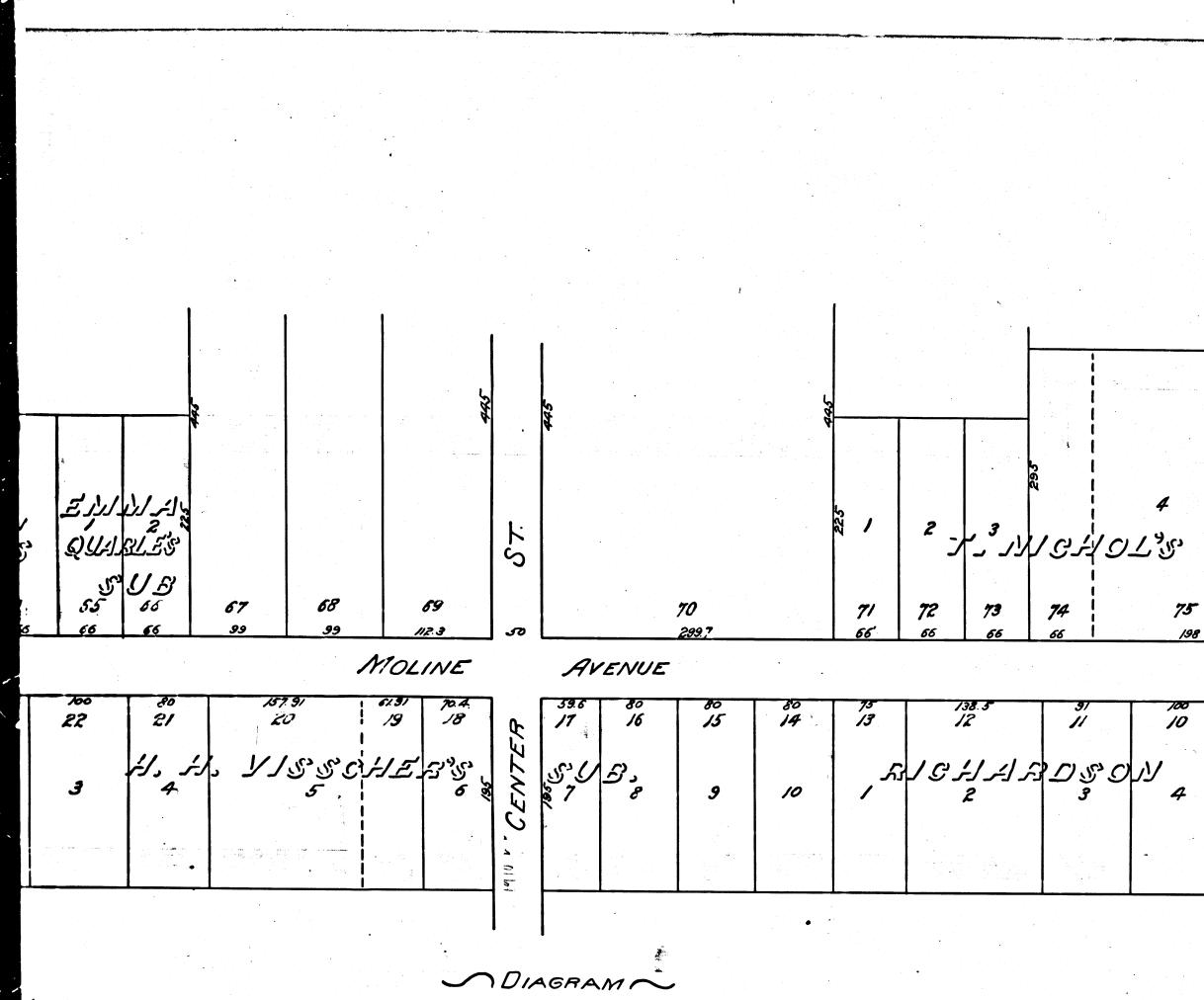
ציט גע גע געע ろ V7512107 CALE 10.5 41 3/ ابر<sup>29</sup> 34-**9** 35. 5 1 2 1 2 1 D 1 2 3 دى جر *ل*ائر کر 2 5 6 5 1 2 5 C B. 2.7 INDEX #8







it ing the assessment district and the land to be taken for the widening of that portion of Moline Avenue just south of do Street, in the City of Pasodena-Colifornia. Also showing the land assessed and the relative location of each district, of, portion of lat or parcel of land and its ormensions. Each block, lat or portion of lat taken or assessed is designated and desby the number marked thereon in red ink, Hereon figures in block ink next to property lines, show each the length of soid line in ther figures in block ink show the numbers of the lots. Solid block lines show original lot lines. Broken block lines shows subdivisions not lefs, Blue and yellow tinting shows the boundaries of the subdivisions named, Green tinting shows the land to be taken for the widenaid Avenue. Fink tinting shows the boundary of the assessment district 5 am is drawn to a scale of 100 ft to one inch. T.D. Allen City Engineer Aug. 1902. Pasodone Col.

5 U.Z. الق الالالاك 5 1.2.1 7 7 0.11 3 7 22 54 55 5 J 27 . 6 56 58 57 59 60 75 78 76 77 79 82 81 83 80 85 84 66 63 63 66 6E 63 63 63 63 11 10 8 7 6 5 4 3 Z رار رویتے ۱ 2 1/1/1/1/ دى كرنيتر نويم كئر سر ح 4 5 יציצוגא בע גריט גריט אין SVB. 5º U.B. 5<sup>4</sup>U2. 153.75 INDEX #8

